

DOWNTOWN ZONING BY-LAW OPEN HOUSE

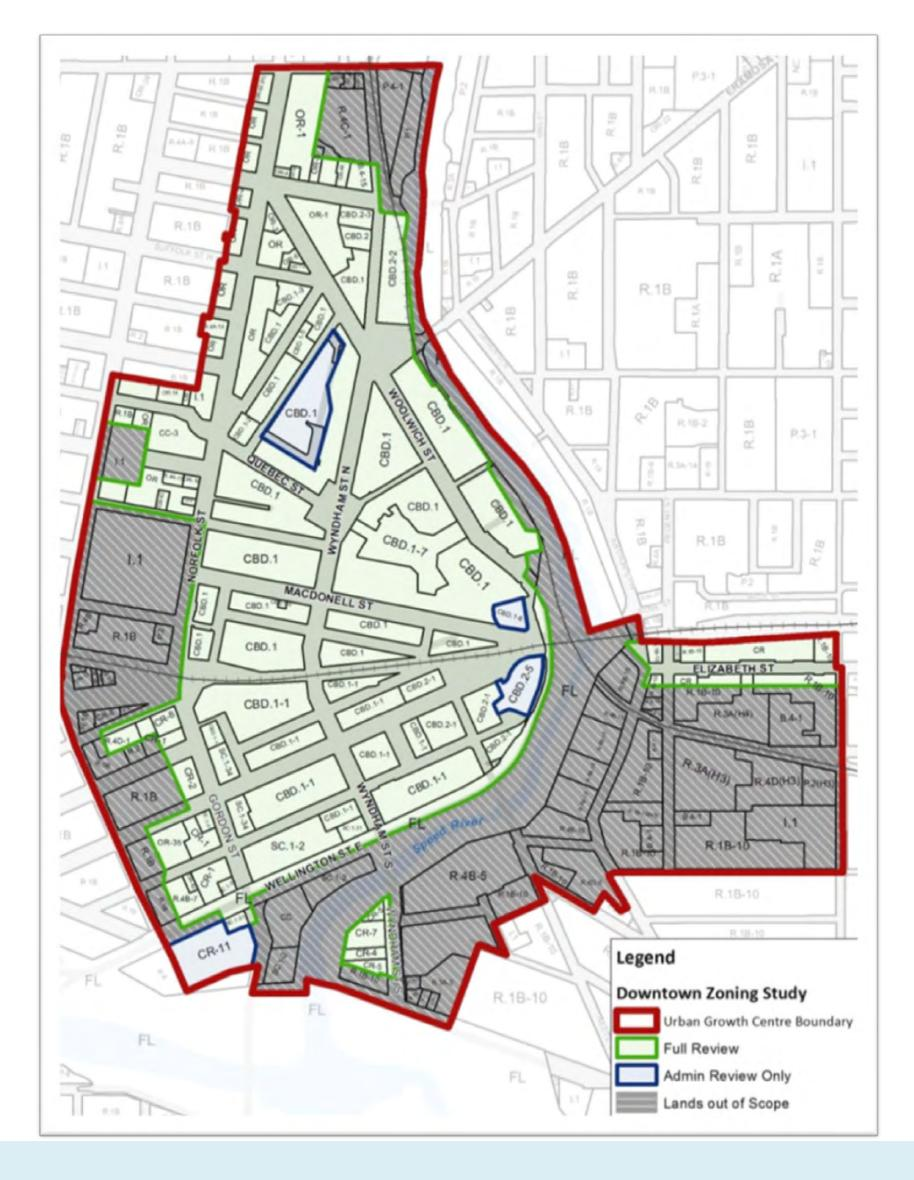
DOWNTOWN ZONING BY-LAW UPDATE

PURPOSE

Downtown zoning by-law regulations are being reviewed in order to:

- Align the Zoning By-law with the Downtown Secondary Plan (DSP);
- Support investment and development in the downtown; and,
- Streamline the work of development review staff.





> Project scope includes:

- Existing CBD.1, CBD.2, OR, and other commercial zones within project boundary
- New zone titles
- Building height & floor space index
- Urban design regulation
- Parking regulations

> Project scope does not include:

- Changes to public view corridors
- Building material regulations
- Review of downtown bar and hotel regulations
- Residential zoning

WHAT IS A ZONING BY-LAW?

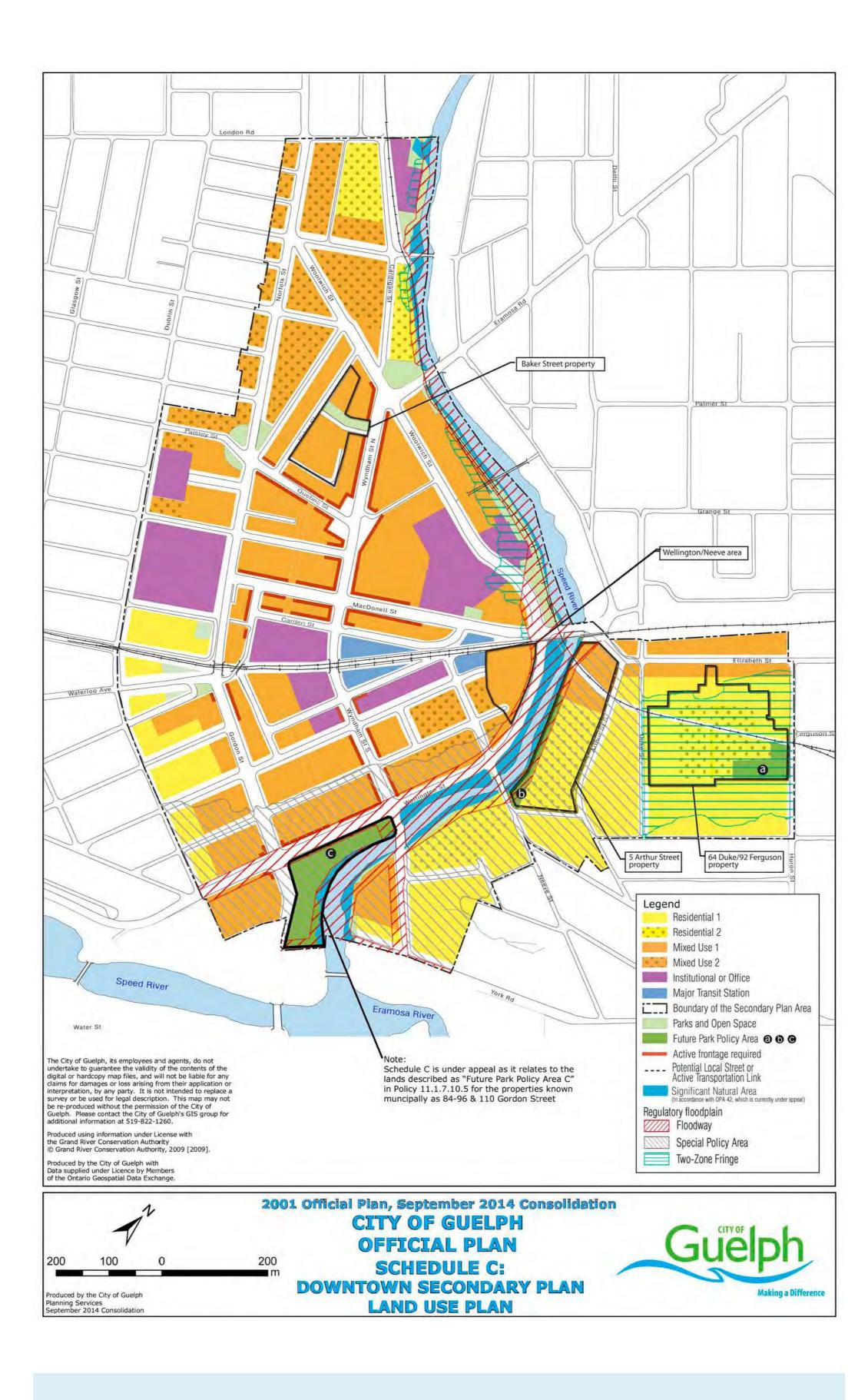
- The Zoning By-law provides legally enforceable regulations that control:
 - The use of land, such as commercial, residential, industrial, or a mix of uses;
 - The types of buildings and structures permitted; and
 - The location of those buildings or structures on a property
- Shapes new development and protects areas from incompatible development
- Legally enforceable regulations
- One tool to achieve objectives of Downtown Secondary Plan.



DOWNTOWN SECONDARY PLAN

The Downtown Secondary Plan (DSP) addresses the requirements of the City's and the Province's Places to Grow growth plan by planning for increased residential development to complement continued commercial and employment growth and cultural activities in Downtown.

The plan replaces the Central Business
District policies previously found within
the Official Plan with policies that apply
to the Downtown. More specifically, the
DSP amended the Central Business
District policies, introduced new land
use designations and defined a new
boundary.



The DSP was adopted by Council in 2012, and later approved by the Ontario Municipal Board.

THE DOWNTOWN SECONDARY PLAN:

- Represents a vision of more people,
 jobs, buildings & activities in Downtown
- Envisions a transformation of identified renewal areas (i.e. area south of CN rail line) into a more urban place





DOWNTOWN PARKING

Parking requirements in the Zoning By-law need to be addressed appropriately in order to achieve the urban vision of an intensified Downtown.

Parking rates that are too high can work against creating a walkable place by creating gaps in the urban fabric. For developers, it can be difficult and costly to incorporate parking spaces. On the other hand, new development can generate additional demand and affect the parking system of the Downtown.



DOWNTOWN PARKING MASTER PLAN

The Downtown Parking Master Plan (DPMP) presented the following zoning direction:

- Align Zoning By-law regulations with the DSP area to reflect urban built-form standards:
 - Rationalize policies and approaches to embed into updated zoning regulations;
 - Consider minimum and maximum parking standards for all uses;
 - Introduce adjustment factors for shared parking, TDM*, bike parking, etc.;
 - Introduce off-street parking option (allowing developer to secure private or municipal parking offsite); and,
 - Review and update on-street operations where land-use objectives have been upgraded (change areas).

*TDM= Transportation Demand Management

PROPOSED PARKING REGULATIONS

Following the direction provided by the Downtown Secondary Plan and the Downtown Parking Master Plan, draft zoning regulations have been developed to:

- Consolidate similar uses to simplify parking requirements in order to facilitate new development and provide flexibility in terms of tenant use;
- Reduce vehicle parking ratios south of the CN rail line;
- Maintain the current regulation that exempts non-residential uses in the CBD.1 area from providing off-street parking;
- Implement a visitor parking supply rate of 0.05 spaces per residential apartment unit within Downtown; and
- Introduce bicycle parking requirements.



BUILT FORM STANDARDS

The Downtown Built Form Standards were prepared in order to provide direction for: the Zoning By-law Update; development applications; and the evaluation of Downtown Community Improvement Plan applications. The Built Form Standards were approved by Council in 2014.

The standards provide direction for new development within the historic core of Downtown Guelph, as well as within Renewal Areas (i.e. lands south of the CN rail line).



DOWNTOWN CHARACTER AREAS



CHARACTER AREAS

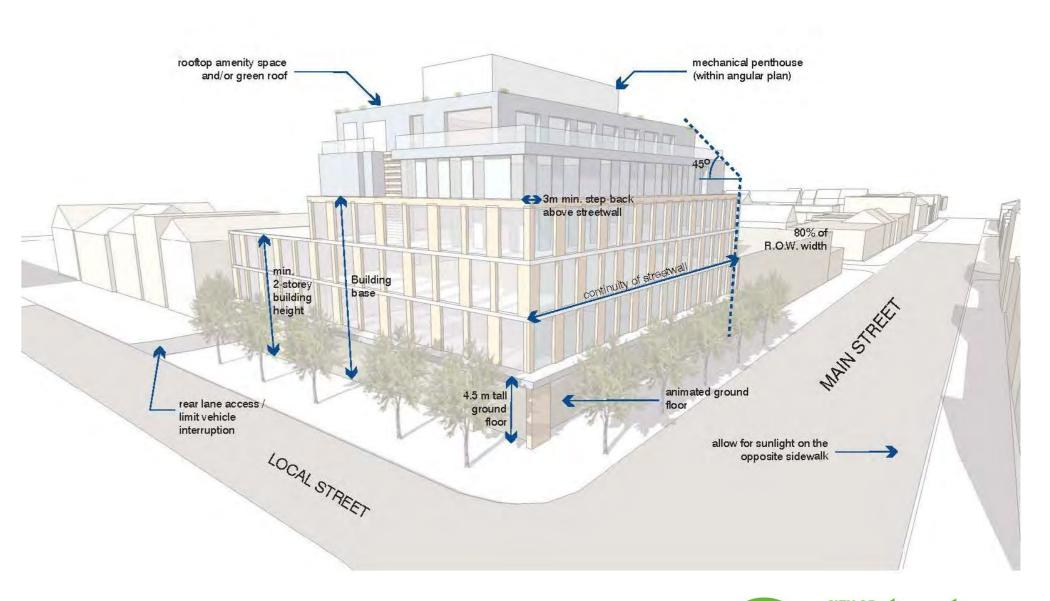


ZONING BY-LAW BUILT FORM REGULATIONS

Building massing can be regulated through Zoning By-laws to help ensure that buildings have a positive impact on the public realm and are compatible with surrounding buildings and uses.

Draft Downtown Zoning By-law Built Form Regulations include:

- Maximum building length
- Maximum floorplate sizes
- Required stepbacks





PROJECT TIMELINE

NEXT STEPS

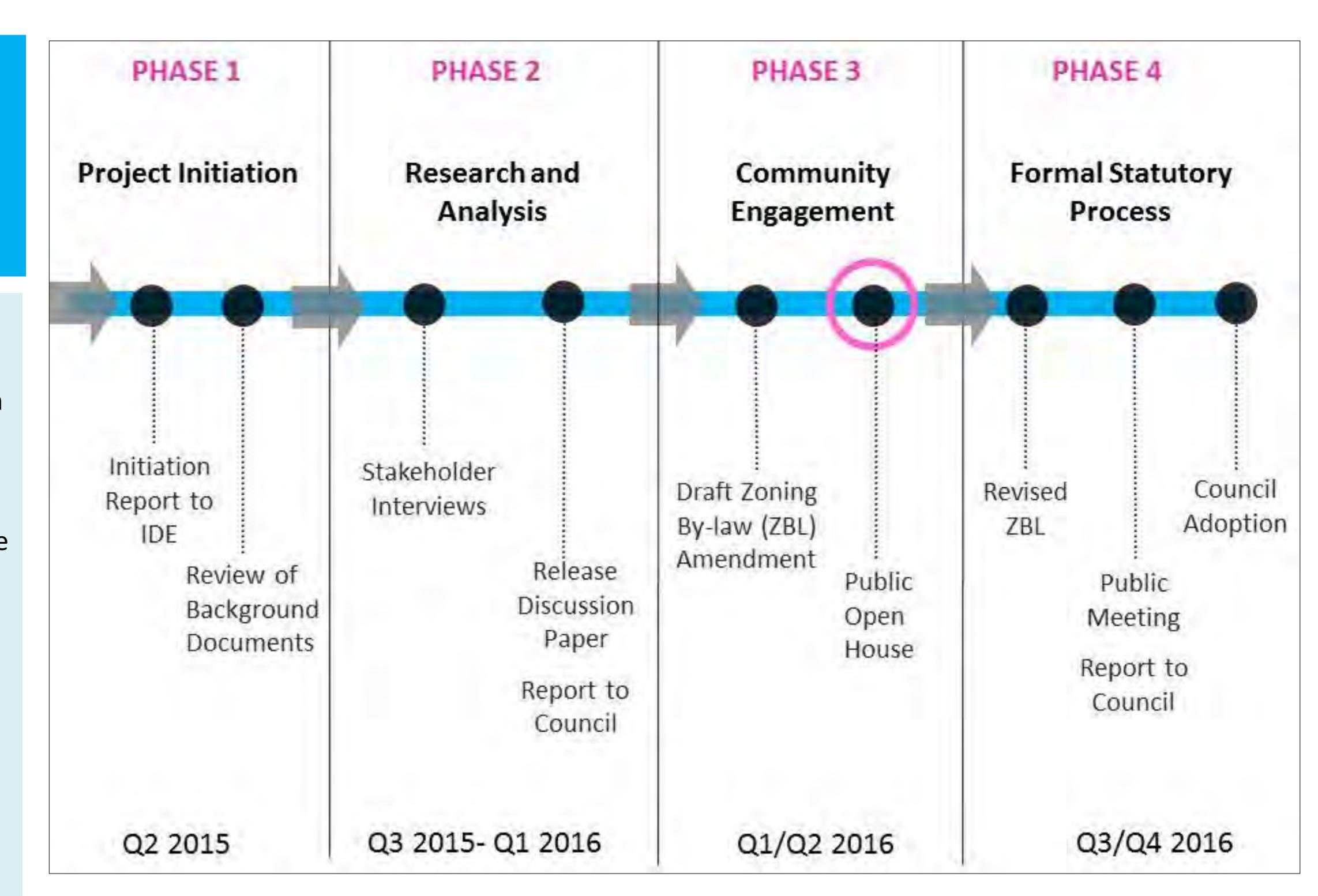
Feedback received on the draft Downtown Zoning By-law will be reviewed and will inform a revised draft Downtown Zoning By-law that will be presented to Council at a statutory public meeting in accordance with the *Planning Act*. This is scheduled for the Fall of 2016.


The draft Downtown Zoning By-law may be further revised and a recommended By-law will be presented to Council for consideration. This is currently planned for Q4 of 2016.

HOW TO GET INVOLVED

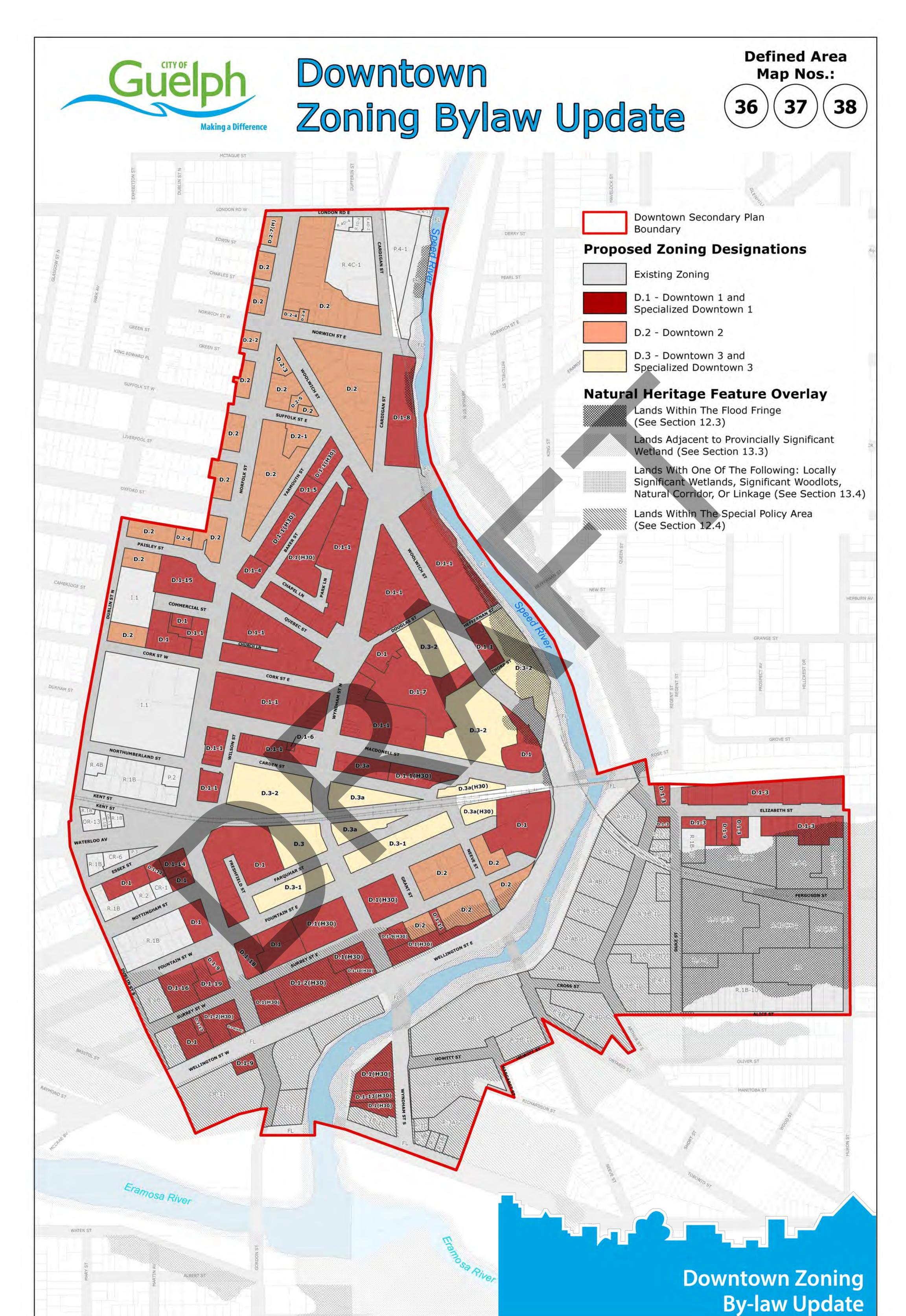
The deadline for comments on the draft Downtown Zoning By-law is Friday July 15, 2016 at 12 noon. Comments can be provided at the open house, emailed to downtownplan@guelph.ca or mailed to City Hall, 1 Carden Street, Guelph, ON N1H 3A1.

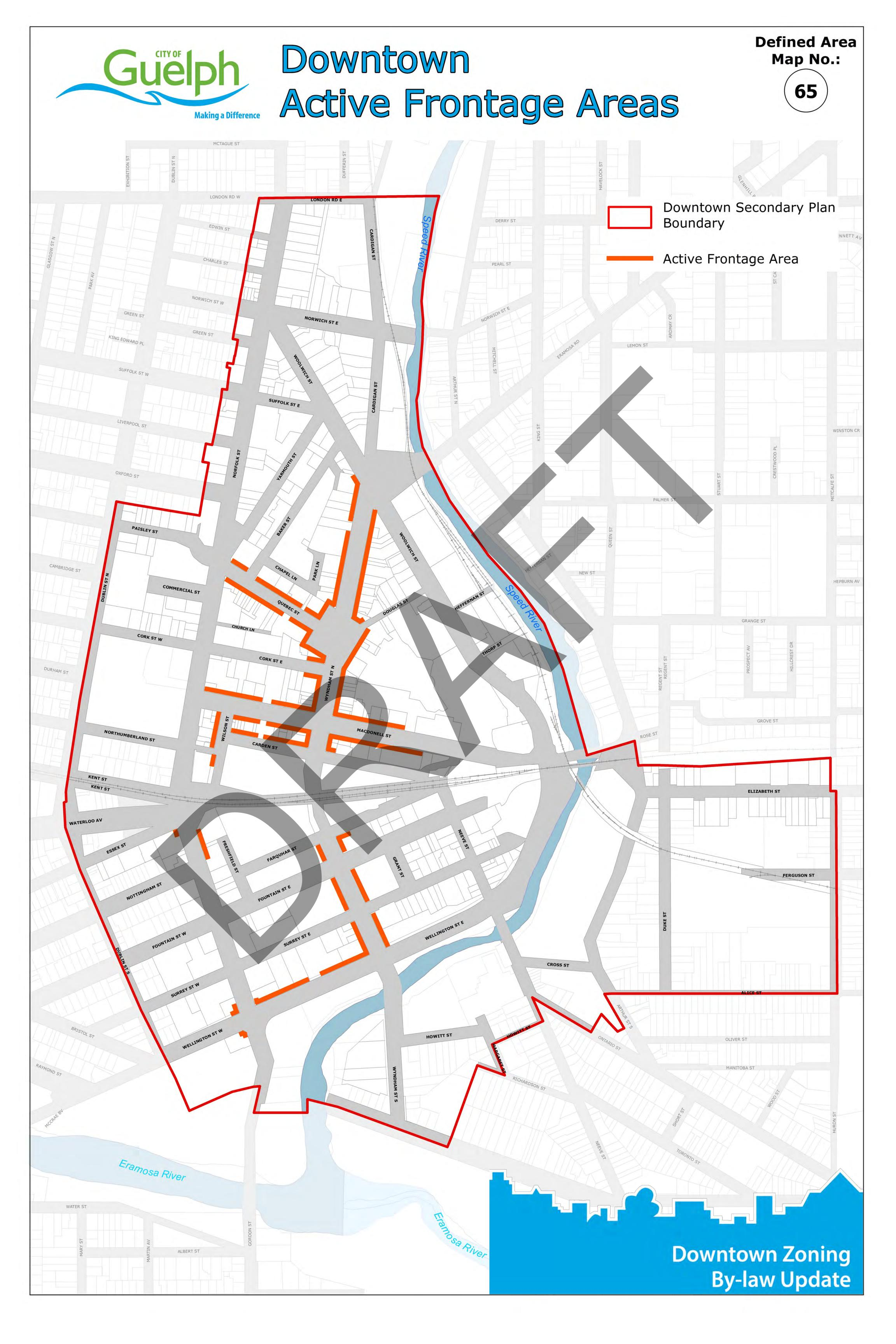
To be added to the project contact list to receive project updates, please provide your name and contact information on a registration card.

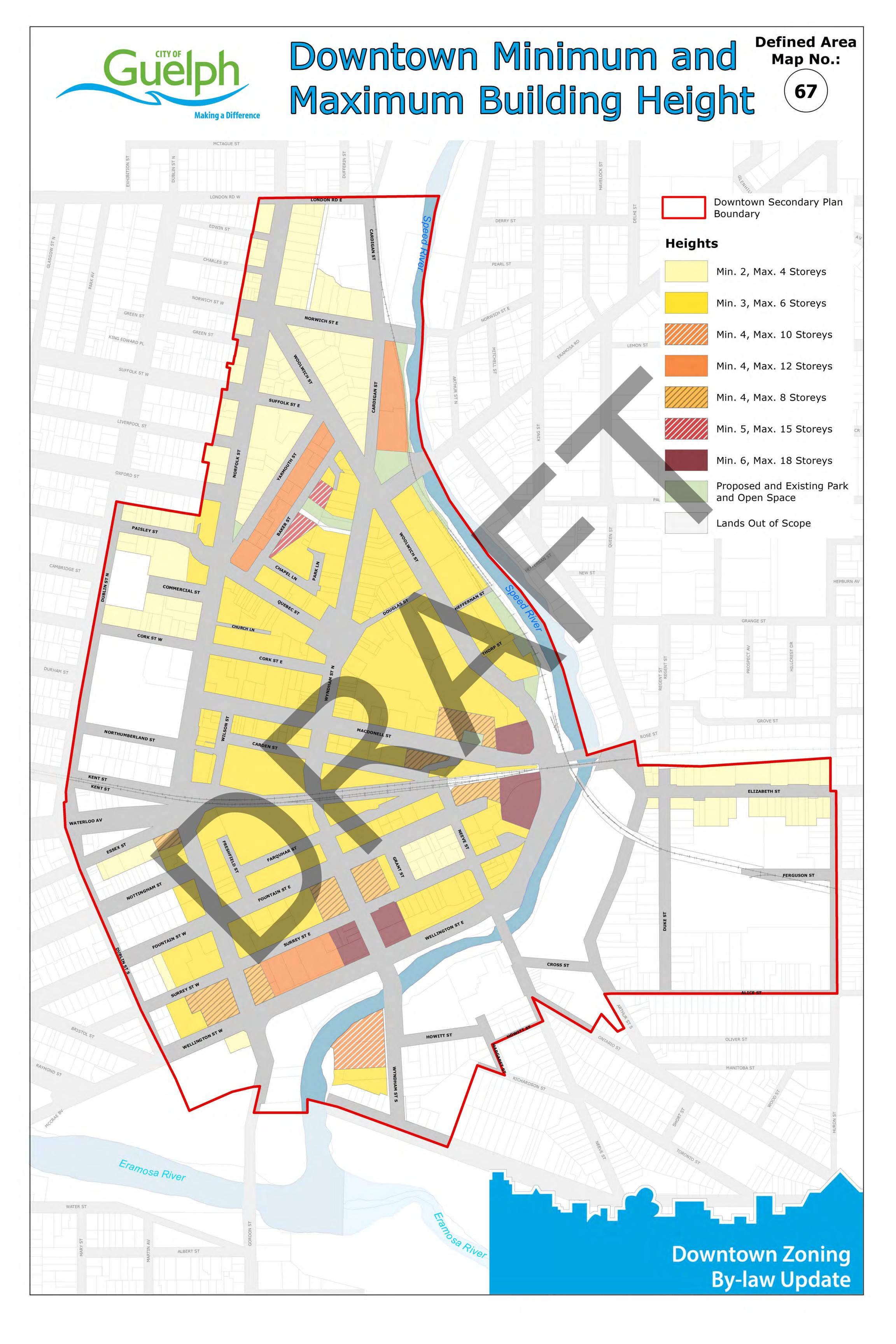


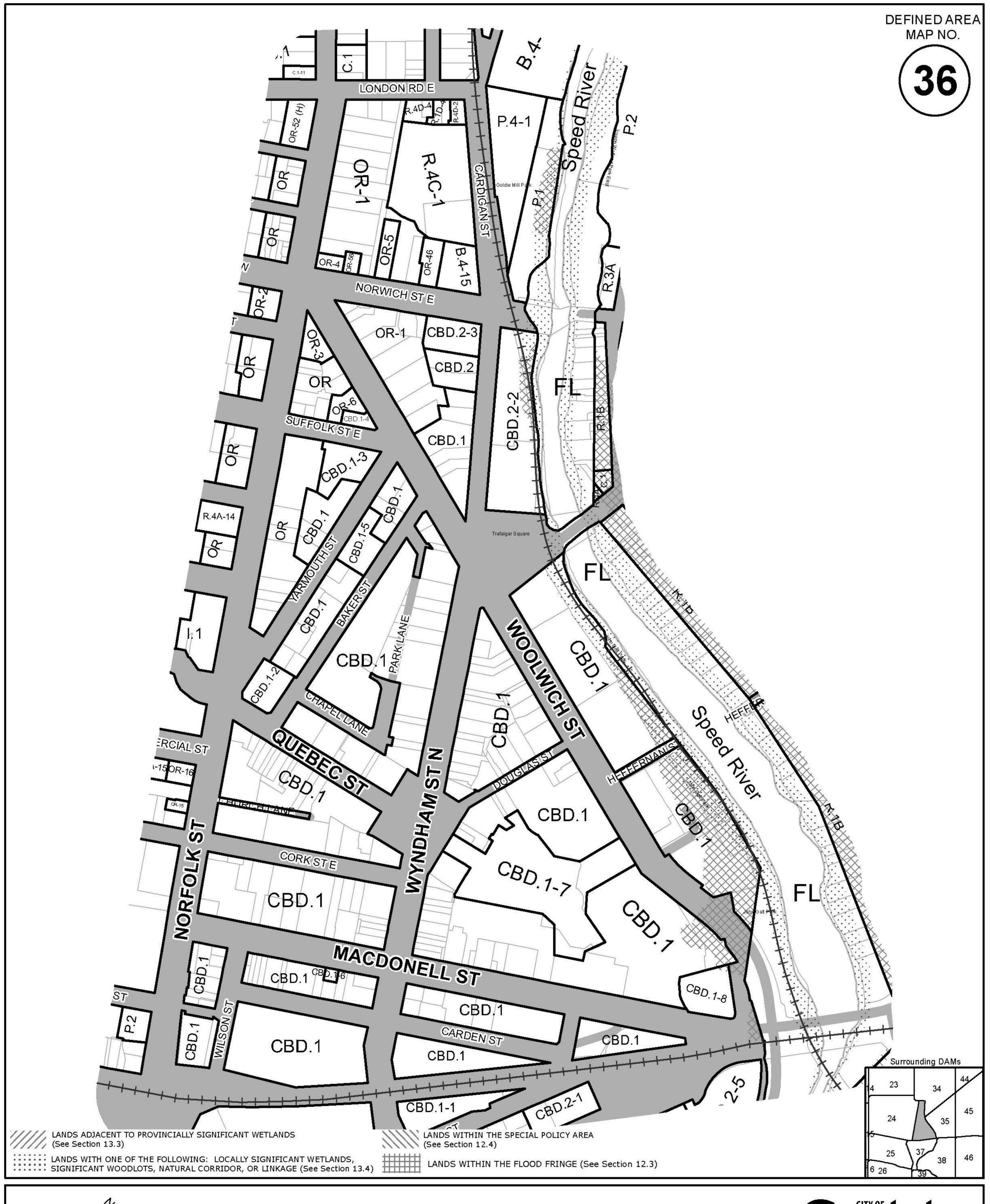















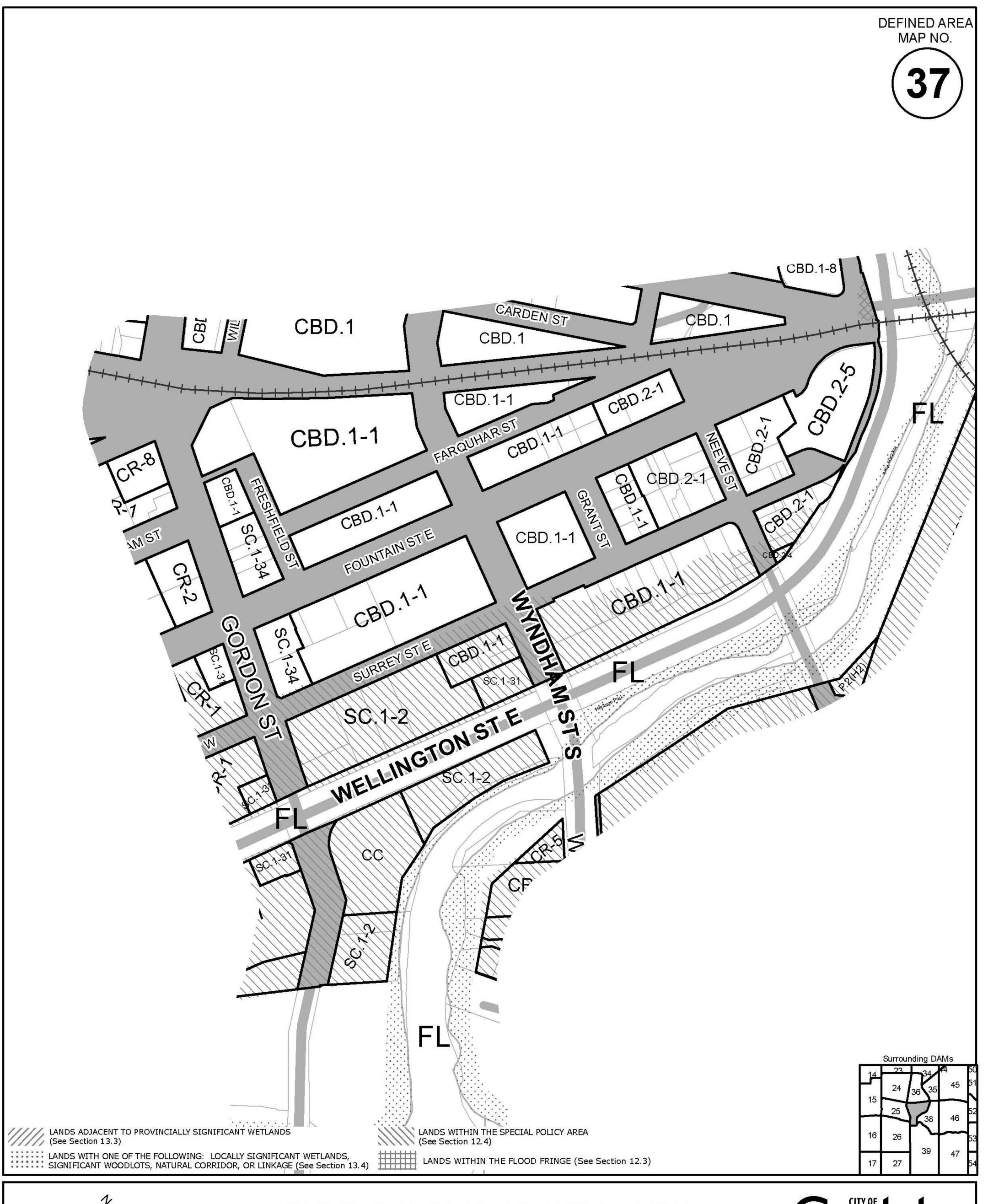
Planning Services

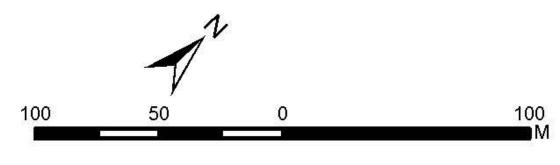
CITY OF GUELPH BY-LAW (1995) - 14864 As last amended by By-law (2012) - 19382



SCHEDULE 'A'







Produced by the City of Guelph

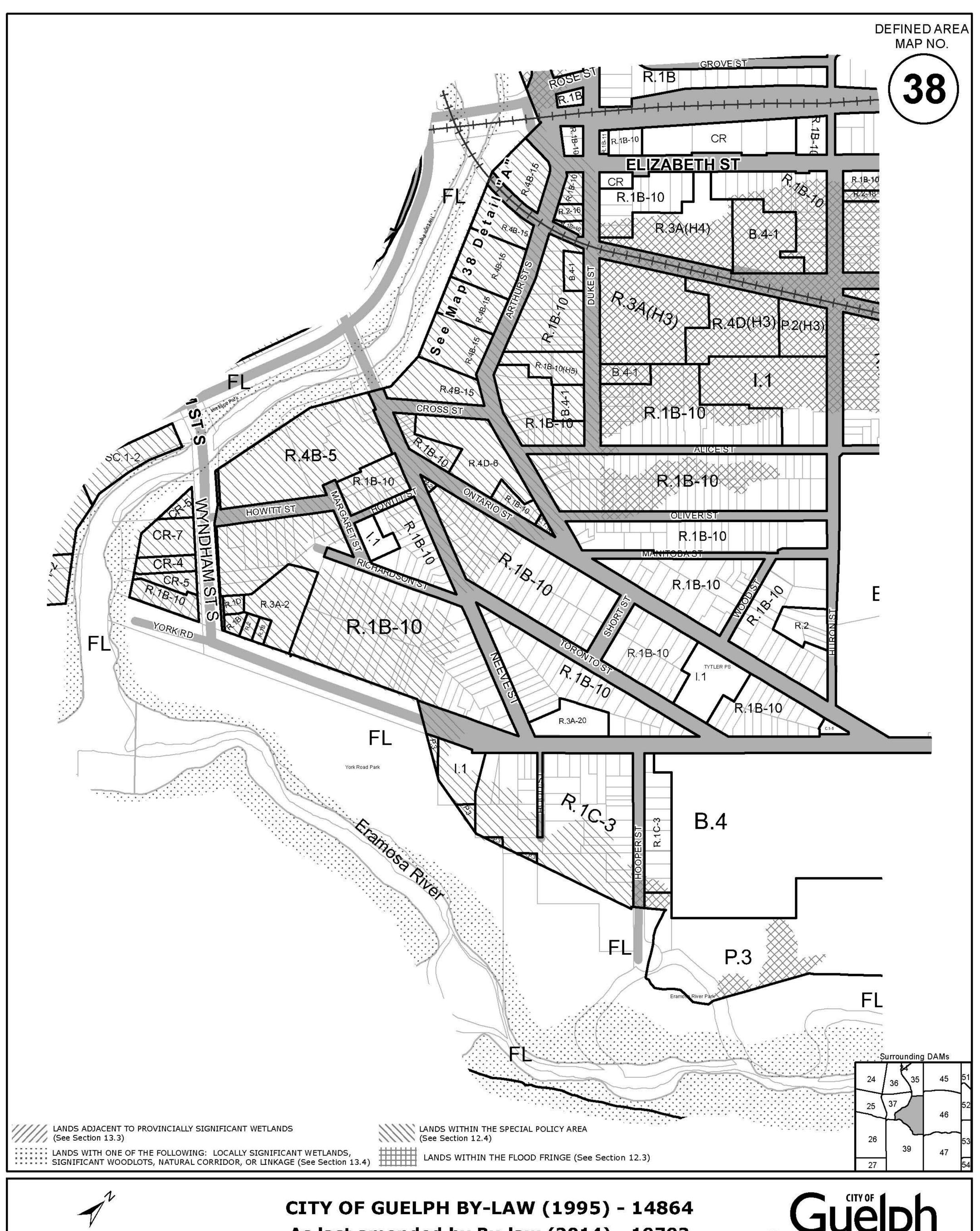
Development Planning

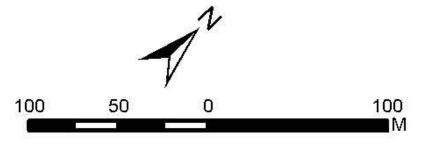
CITY OF GUELPH BY-LAW (1995) - 14864 As last amended by By-law (2014) - 19703

SCHEDULE 'A'









Produced by the City of Guelph Planning Services

As last amended by By-law (2014) - 19793

SCHEDULE 'A'



