# WELCOME

Thank you for attending tonight's Open House

The materials presented today are the products of a week-long design charette.

## **DESIGN CHARETTE** CLAIR-MALTBY SECONDARY PLAN



- 1 Open House
- 2 Council Presentation

## **Contact Us**

## Stacey Laughlin, MCIP, RPP

Senior Policy Planner Planning, Urban Design and Building Services stacey.laughlin@guelph.ca

Arun Hindupur, M.Sc., P.Eng. Supervisor, Infrastructure Engineering Engineering and Capital Infrastructure Services arun.hindupur@guelph.ca

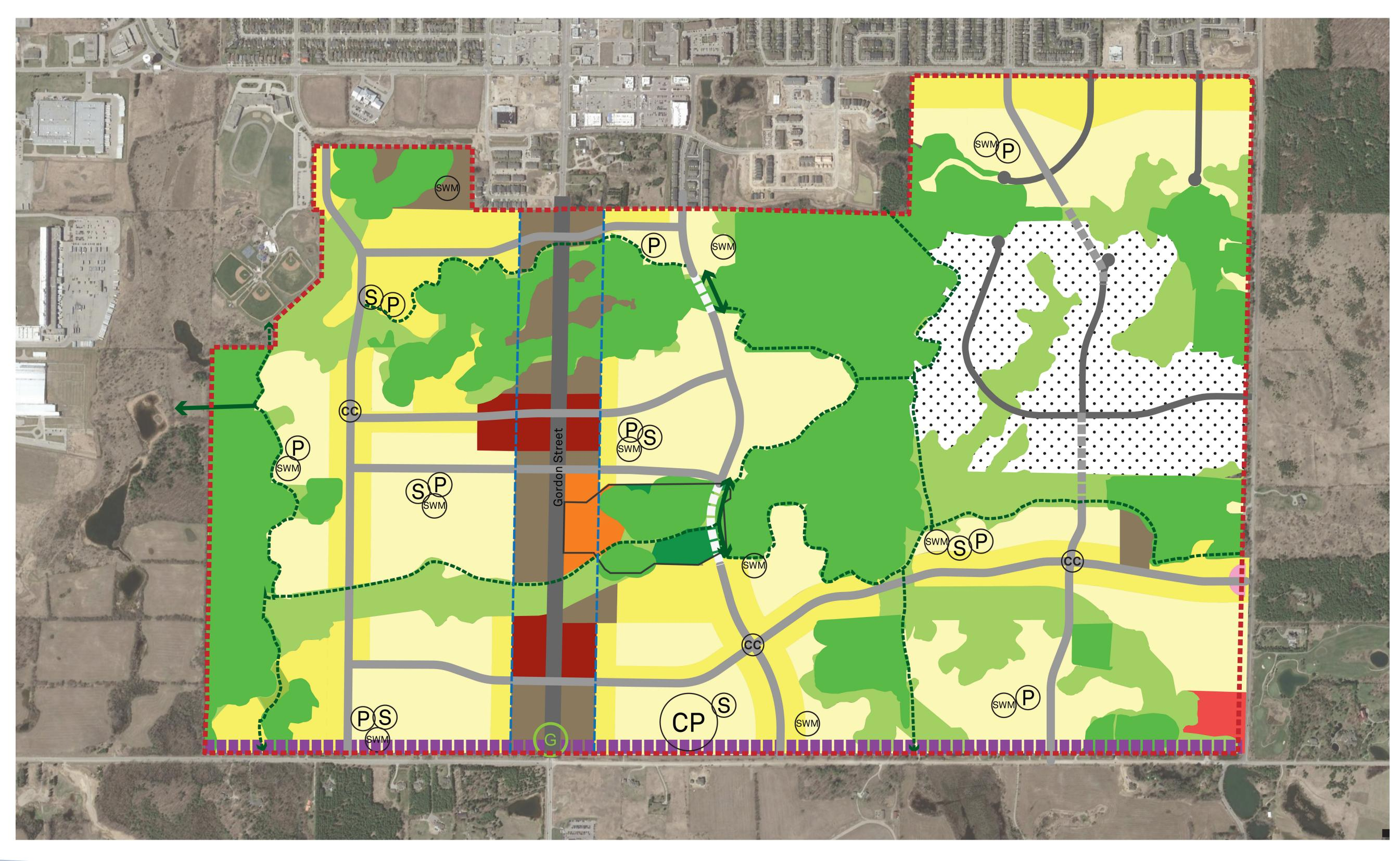
## 4:30 - 6:30 pm

## 6:30 pm





## PRELIMINARY PREFERRED COMMUNITY STRUCTURE



## **DESIGN CHARETTE** CLAIR-MALTBY SECONDARY PLAN

### LEGEND

LEGEND
Clair-Maltby Secondary Plan Boundar
Cultural Heritage Landscape
Urban-Rural Transition Zone
Gordon St. Corridor
Streets and Trails
Existing Street Network
Proposed Street and Cycling Network
Future Street Connection
Road Link Assessment Area
Proposed Trail Network
Potential Active Transportation Link
Parks, Schools, and Features
P Neighbourhood Park
CP Community Park
S Elementary School
SWM Stormwater Infiltration Areas
CC Convenience Commercial Area
G Gateway
Natural Heritage System
May Permit Essential Transportation Infrastructure
Does Not Permit Transportation Infrastructure
Land Use
Low Density (Residential)
Medium Density (Residential)
High Density (Residential)
Mixed Use
Neighbourhood Commercial
Service Commercial
Mixed Office / Commercial
•••• Reserve Lands
Open Space

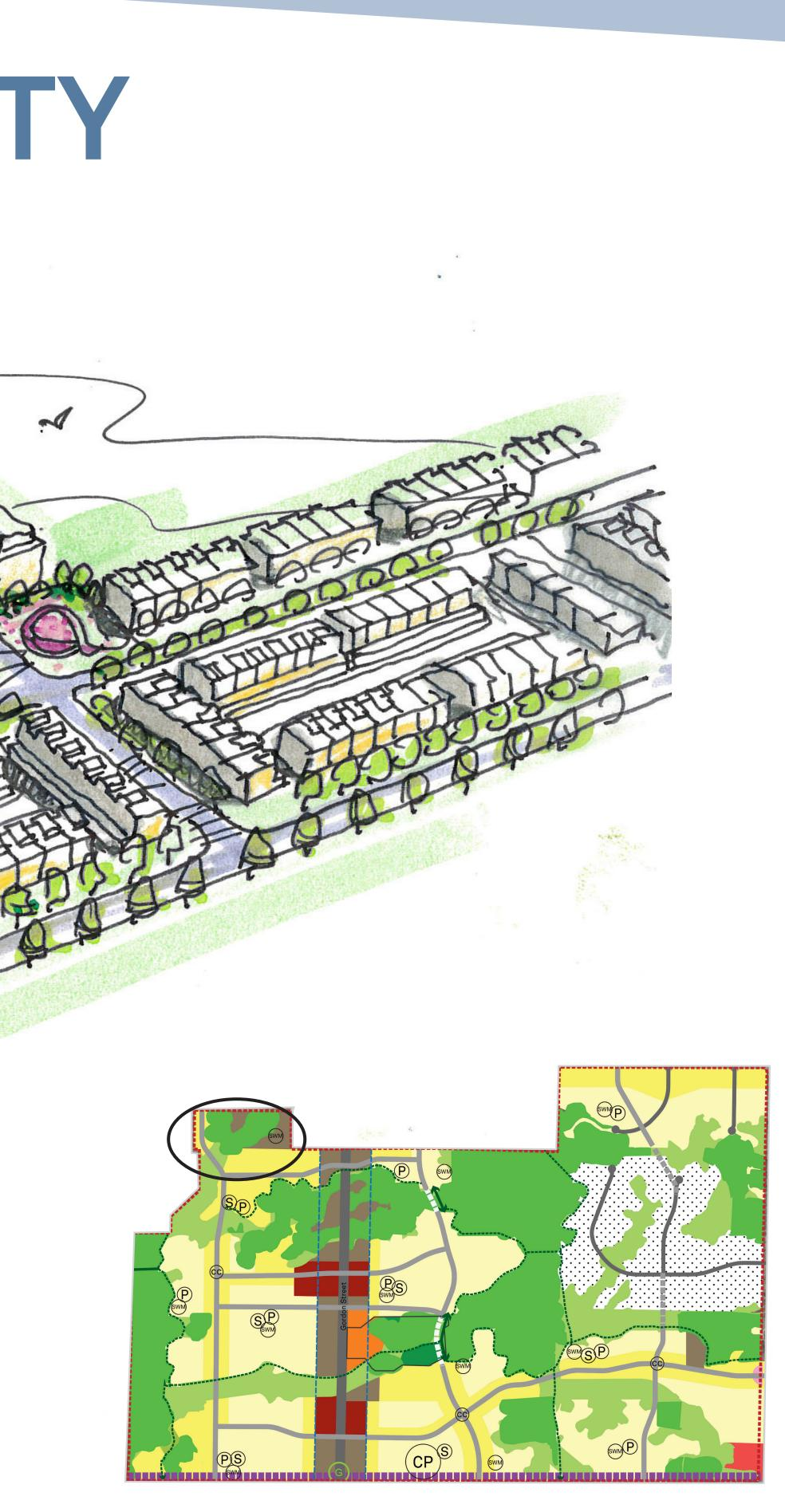
Clair-Maltby Transform. Connect. Community.



# **CONNECTIONS TO THE COMMUNITY**



## **DESIGN CHARETTE** CLAIR-MALTBY SECONDARY PLAN









## **DESIGN CHARETTE** CLAIR-MALTBY SECONDARY PLAN





# **RESPECTING NATURAL HERITAGE**

Dry Stormwater Infiltration Area -




## **DESIGN CHARETTE** CLAIR-MALTBY SECONDARY PLAN







## **GREEN GATEWAY**












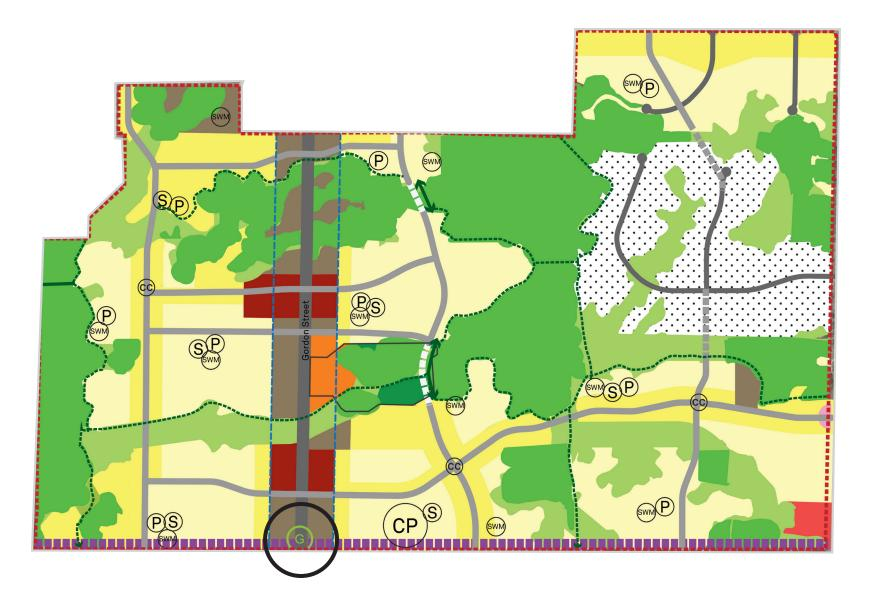


## **DESIGN CHARETTE** CLAIR-MALTBY SECONDARY PLAN















## Clair-Maltby Transform. Connect. Community.

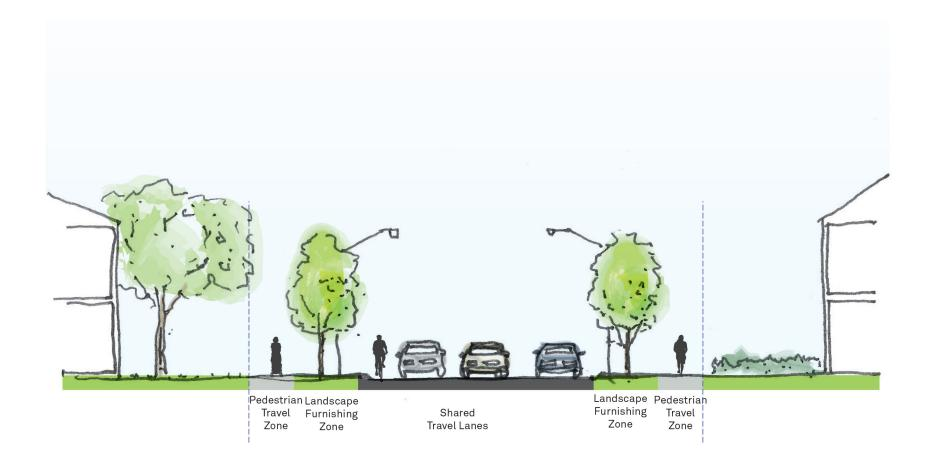


# **STREETS AND BLOCKS**

### Gordon Street



Typical Local Street



Preliminary Street Sections

## **DESIGN CHARETTE** CLAIR-MALTBY SECONDARY PLAN

### Collector Street Option







## Typical Trail







## What do you envision for Clair Maltby? Place the stickers provided on images that you like, or use the Post-It Notes for suggestions not shown in the precedent images below.





## **OPEN SPACE**





### Natural Heritage Areas






Neighbourhood Parks

Community Parks

Parkettes





















A WARR WITH AND - + A



## **DESIGN CHARETTE** CLAIR-MALTBY SECONDARY PLAN


### What do you envision for Clair Maltby? Place the stickers provided on images that you like, or use the Post-It Notes for suggestions not shown in the precedent images below.






## BUILT FORM



















## **DESIGN CHARETTE** CLAIR-MALTBY SECONDARY PLAN

### What do you envision for Clair Maltby? Place the stickers provided on images that you like, or use the Post-It Notes for suggestions not shown in the precedent images below.





## **GREEN ELEMENTS**



















## Green Links




Cycling Trails and Multi Use Paths

## **DESIGN CHARETTE** CLAIR-MALTBY SECONDARY PLAN







## What do you envision for Clair Maltby? Place the stickers provided on images that you like, or use the Post-It Notes for suggestions not shown in the precedent images below.



