

Public Meeting April 3, 2018







Agenda

1. Presentation

7:00 - 7:30 PM

- What is a Charrette
- Structuring Elements and Vision and Guiding Principles
- Community Structure Alternatives
- Green Infrastructure and Building Typologies
- Workshop Introduction
- 2. Workshop Evaluation of Alternatives

7:30 - 8:45 PM

3. Report Back and Next Steps

8:45 - 9:00 PM





The Secondary Plan Process

& BACKGROUND ANALYAIS





(MESP)



What is a Charrette?

A multi-disciplinary, intensive and collaborative design and planning workshop inclusive of all affected stakeholders with the aim of developing a design or vision for a project or planning activity.

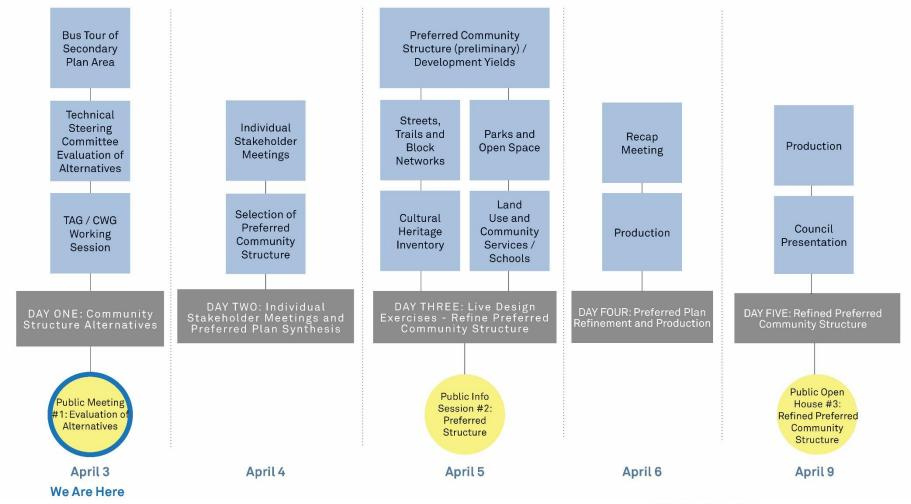


Literally, charrette is from the French term for "cart" or "chariot."





Design Charrette Overview

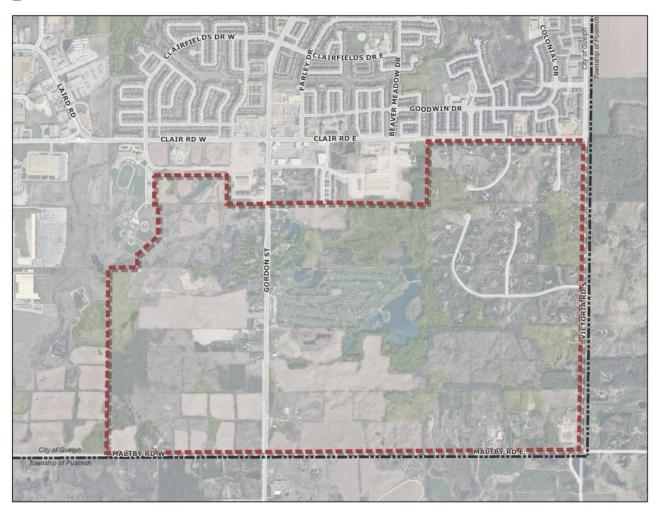






Structuring Elements

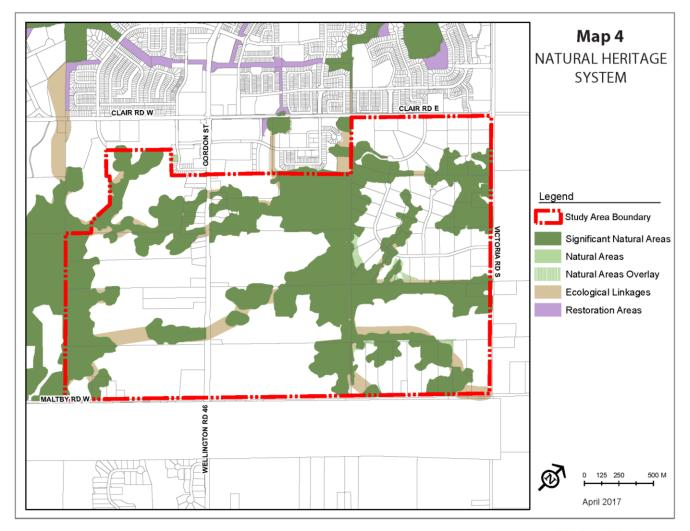
Study Area







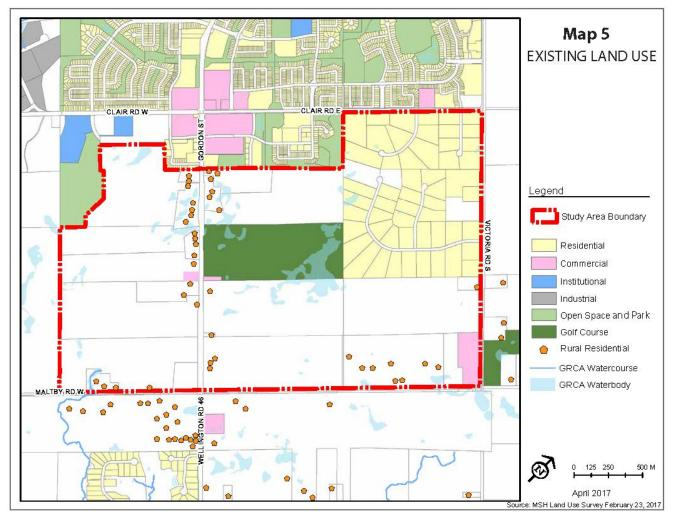
Natural Features







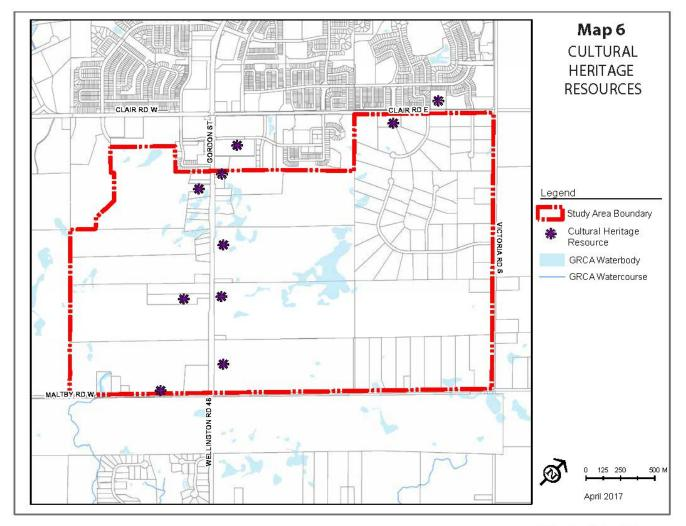
Existing Land Use







Cultural Heritage Resources







Vision

Clair Maltby will be a vibrant, urban community that is integrated with Guelph's southern neighbourhoods, as well as having strong connections to Downtown, employment areas and the rest of the City.

The Natural Heritage System and the Paris Moraine provided the framework for the balanced development of interconnected and sustainable neighbourhoods.

The area will be primarily residential in character with a full range and mix of housing types and a variety of other uses that meet the needs of all residents.

A system of parks, open spaces and trails will be interwoven throughout to provide opportunities for active and passive recreation.

Guiding Principles







Healthy and Sustainable



Interconnected and Interwoven



Balanced and Liveable











Community Structure Alternatives

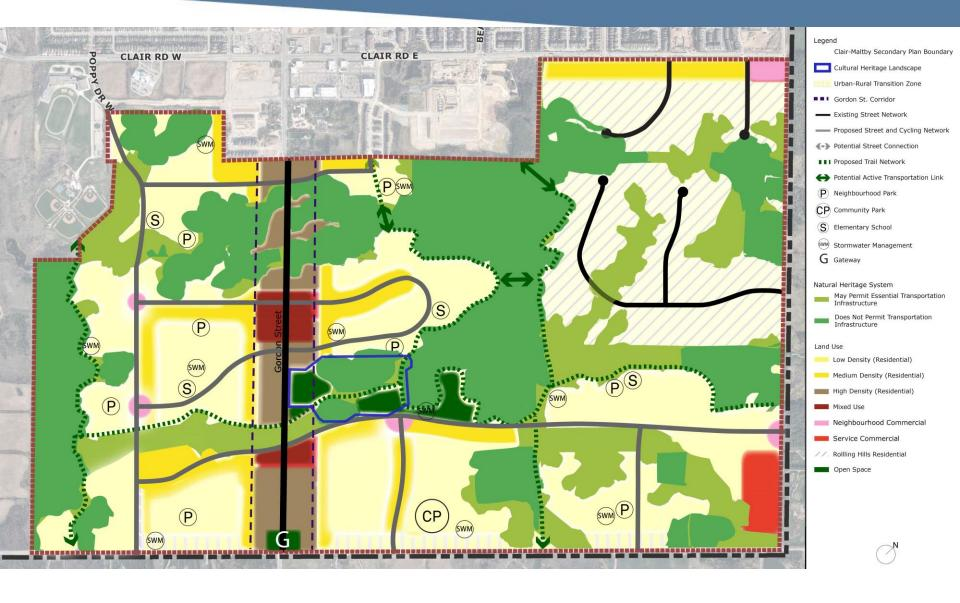








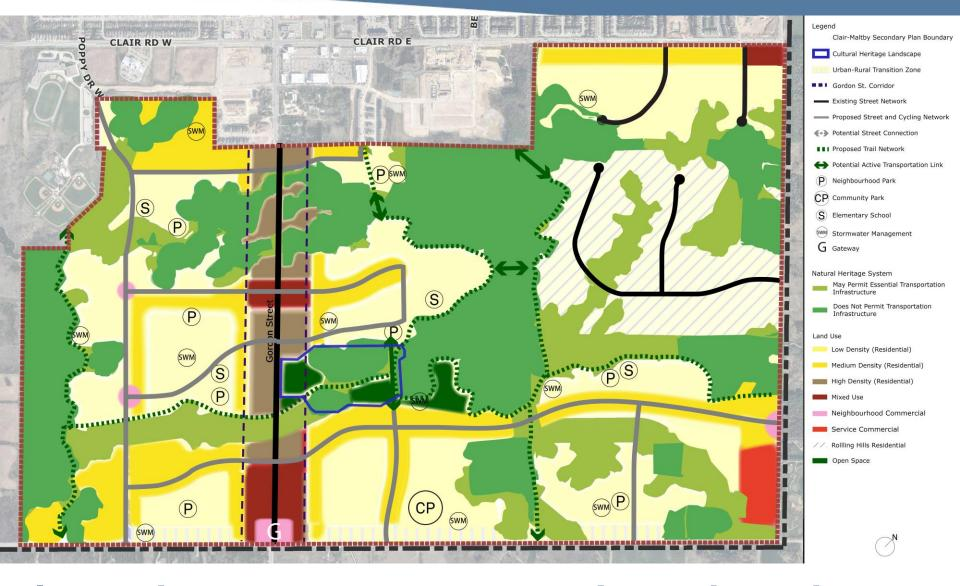




Alternative 1: Featuring the Green



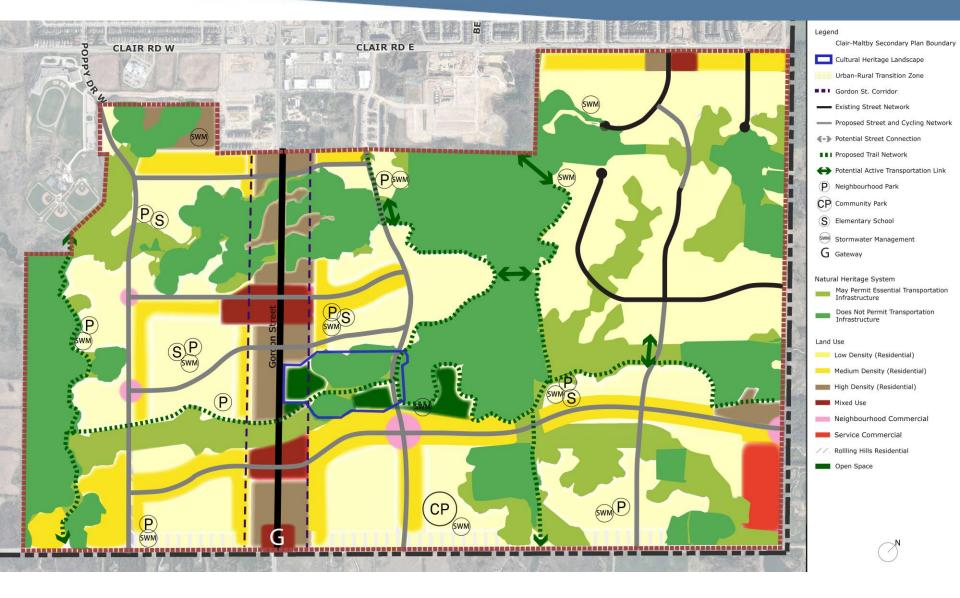




Alternative 2: Focus on Community and Services







Alternative 3: Connected and Urban





Land Use Typologies





Low Density Residential











Medium Density Residential















High Density Residential















Mixed Use













Neighbourhood Commercial















Natural Heritage System












Community Parks













Neighbourhood Parks















Stormwater Management

















Gateways















Streets and Blocks













Cycling Trails and Multi-Use Paths















Workshop Exercise (Evaluating the Alternatives)

At your tables:

- Exercise #1 15 min: Vibrant and Urban
 - Land uses are...
- Exercise #2 15 min: Green and Resilient / Healthy and Sustainable
 - Parks and open spaces are...
- Exercise #3 15 min: Interconnected and Interwoven
 - The street network connects...
- Exercise #4 15 min: Balanced and Liveable
 - Provides appropriate...





Thank You



